Area Navigation (RNAV) and Required Navigation Performance (RNP)


Program Overview

Presented to: CDA Workshop

By: Bruce Tarbert

RNAV and RNP Group

Date: January 19,2006



Roadmap for Performance-Based Navigation

- The FAA published the *Roadmap* in July 2003
- Collaborative effort among aviation industry stakeholders
 - Performance-Based Operations Aviation Rulemaking Committee (PARC)
- Aligned with FAA *Flight Plan, ATO Business Plan,* OEP, and RTCA
- Updating December 2005 to reflect lessons learned

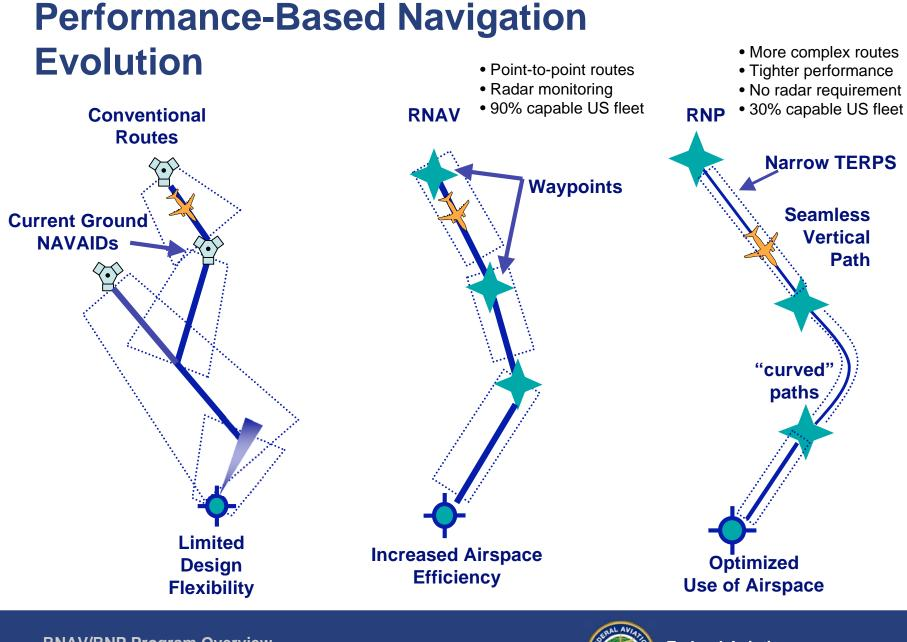




What is "Performance-Based Navigation"?

- Aviation authorities specify the aircraft capabilities and performance requirements necessary to operate in a given airspace or use a given procedure (instead of specifying required technologies or specific avionics)
 - RNAV is achieved through a combined use of aircraft navigation accuracy, route separation and/or air traffic control intervention (e.g., via radar monitoring, automatic dependent surveillance (ADS), multilateration, communications)
 - RNP is RNAV operations with on-board navigation containment, monitoring and alerting

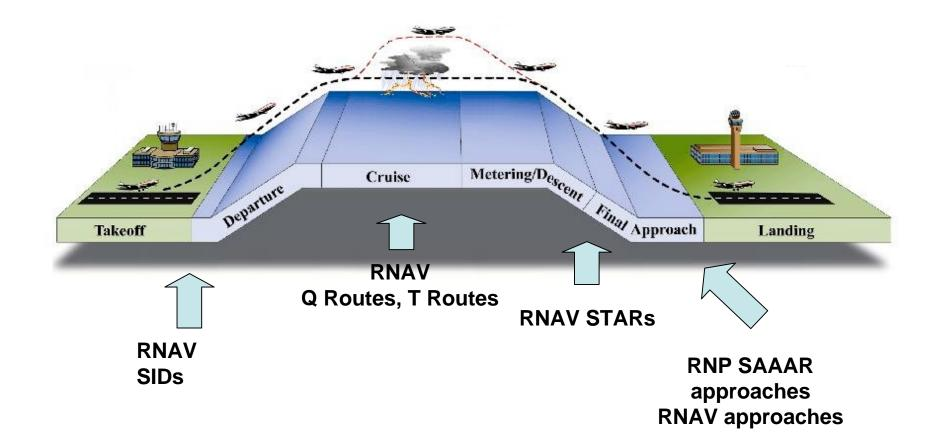




RNAV/RNP Program Overview January 19, 2006



Performance-Based Navigation In All Phases of Flight "Snapshot" of Current U.S. Implementations





Enabling Criteria, Guidance and Tools

- Part 75 Revision for RNAV routes
- AC 90-100
 - US Terminal and En Route Area Navigation (RNAV) Operations
- Order 7470.1
 - DME/DME Evaluation
- Order 8260.44A
 - Civil Utilization Of Area Navigation (RNAV) Departure Procedures
- RNAV-PRO DME Screening Tool
- TARGETS development tool
- Order 8260.53
 - United States Standard for Instrument Departures that use Radar Vectors to Join RNAV Routes
- AIM Revisions for RNAV
- Charting Specifications for RNAV routes and procedures
- Notice 8000.302
 - Stand-Alone Area Navigation (RNAV) Transition Procedures



Enabling Criteria, Guidance and Tools (Completed)

• AC 90-96A

 Approval of U.S. Operators and Aircraft to Operate Under Instrument Flight Rules (IFR) in European Airspace Designated for Basic Area Navigation (B-RNAV) and Precision Area Navigation (P-RNAV)

• AC 20-153

 Acceptance of Data Processes and Associated Navigation Databases

• Notice 8000.300

 Required Navigation Performance (RNP) Airworthiness Approval, Operational Approval, and Design Guidelines for Special Aircraft and Aircrew Authorization Required (SAAAR) Approach Procedures

• Order 8260.52

 United States Standard for Required Navigation Performance (RNP) Approach Procedure with Special Aircraft and Aircrew Authorization Required (SAAR)



Enabling Criteria, Guidance and Tools (Completed)

- US RNP SAAAR Criteria (FAA Order 8260.52) was submitted to the ICAO OCP as a model for international criteria for RNP approach procedures
 - OCP accepted the order in total
 - A drafting group will adapt the order to be consistent with PANS-OPS
 - Intent is to publish this criteria as a stand-alone document supplementing PANS-OPS
 - The end state objective is to have mature criteria for introduction into PANS-OPS at OCP/15 in the fall of 2007

• AC 90-101

 Approval for RNP procedures with Special Aircraft and Aircrew Authorization Required (SAAAR)



FY2005 Highlights

- Published 6 RNP Special Aircraft and Aircrew Authorization Required (SAAAR)
 - 1 public RNP SAAAR
 - 4 special RNP SAAARs
 - 1 special RNP Parallel Approach Transition (RPAT)
- Published/Implemented 25 RNAV Routes
 - 21 high altitude (Q-Routes)
 - 4 low altitude (T-Routes)
- Implemented 58 Standard Terminal Arrivals (STARs) and Standard Instrument Departures (SIDs)



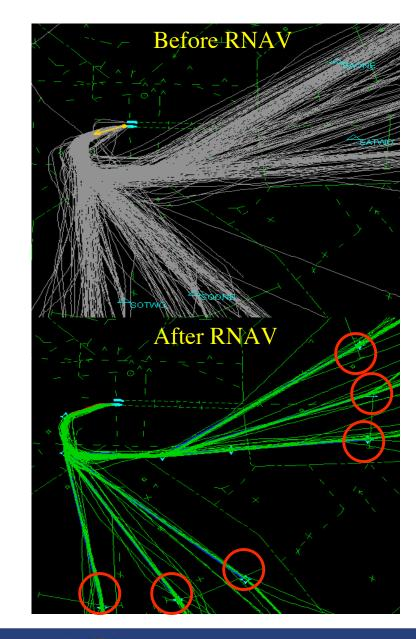
RNAV Departure and Arrival Procedures Examples of Near-term Implementation

Airport	Date	Procedure
Las Vegas (America West, Southwest)	Nov 2004	4 STARs and 5 SIDs
Dulles (United, Independence Air)	Jan 2005	4 STARs
Philadelphia (US Airways)	March 2005	2 STARs
Atlanta	April 2005	4 STARs
(Delta)		13 SIDs
Dallas Fort	September	16 SIDs
Worth	2005	
(American)		



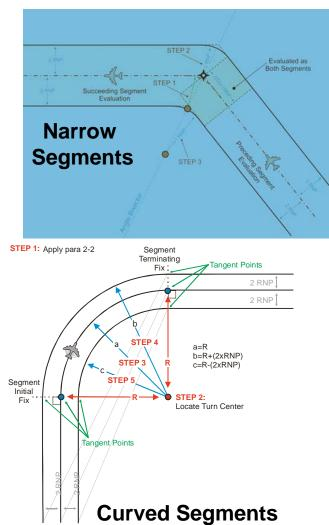
Atlanta RNAV Departure Procedures April 2005

- Approx 90% of 1350 daily IFR departures are RNAV capable
- Structured "lanes" to en route airspace
- Over 4,000 routine daily pilot/controller voice transmissions eliminated (30% reduction)
- Delta Airlines estimates \$30M annual savings
 - Decreased taxi times
 - Decreased departure delays
 - Improved flight profiles
 - Reduced distances





RNP SAAAR Approach Criteria Enabling Features

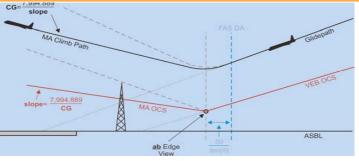


RNAV/RNP Program Overview January 19, 2006 Narrow lateral linear segments (RNP-0.3 or less with no secondary buffers)

Curved segments anywhere along the approach (Radius-to-fix legs with shorter leg lengths)

Guided, narrower turns on missed approaches (Radius-to-fix legs, and RNP-1 or less)

Performance-based Vertical Profiles (Vertical Error Budget vs. Barometric Vertical Nav)




Vertical Profiles & Missed Approach



RNP SAAAR Approach Applications and Priorities

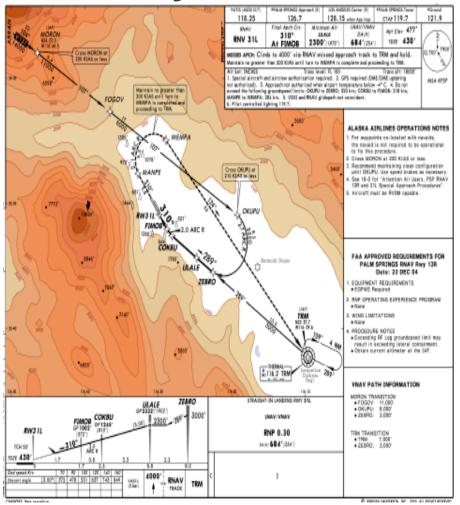
Analysis of Top 100+ Airports

Airports	Characteristics
Tier 1	 Near-term capacity needs, with national impact
	 Safety enhancement applications
Tier 2	Regional capacity impact
	 Access & safety enhancements
Tier 3	 Single runway access and safety enhancement
	 Future airspace de- confliction





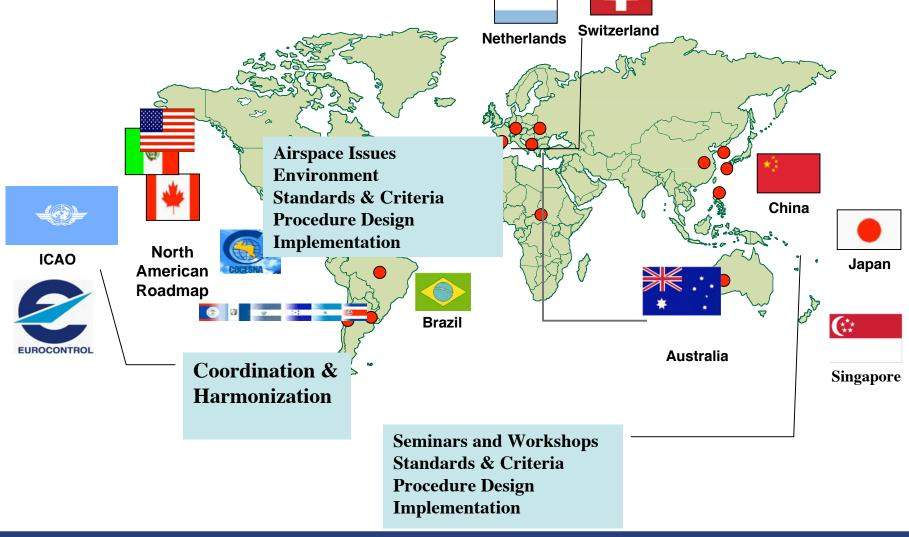
Palm Springs RNP Approach January 2005



- Avoids non-precision approach into a valley with mountainous terrain
- Safety enhancement, with guided, stabilized 3D path to runway
- Reduced time & distance (approximately 30 miles)
- Reduced minima, averting cancellations & diversions
 - 20 flights "saved" in first few weeks of implementation
 - A SAVE is a flight that would have been canceled or diverted if the RNP procedure was not available



International Harmonization and Coordination





International

- Work with ICAO and EUROCONTROL on international standard for RNAV and RNP
 - ICAO RNP Study Group agreed to move forward single ICAO RNAV standard (AC90-100, TGL10)
 - Revise RNP Manual (Doc 9613)

• Support international harmonization

- North American Aviation Trilateral (NAAT)
 - Signed Joint Strategy for Implementation of Performance-Based Navigation in North America
 - FAA, Transport Canada, DGAC Mexico, NAV CANADA, and SENEAM
- Departamento de Controle do Espaço Aéreo (DECEA) (Brazil)
- Asia-Pacific Economic Cooperation (APEC)
- European Organisation for the Safety of Air Navigation (EUROCONTROL)
- Japan Civil Aviation Bureau (JCAB)
- Civil Aviation Authority of China (CAAC)
- Caribbean/South American (CAR/SAM) Regional Planning and Implementation Group (GREPECAS)



Flight Standards "Special" Approval Process

Waiting on slides from Les

